

## PC-21-05

## Waterstone Phase 1A Preliminary Plat

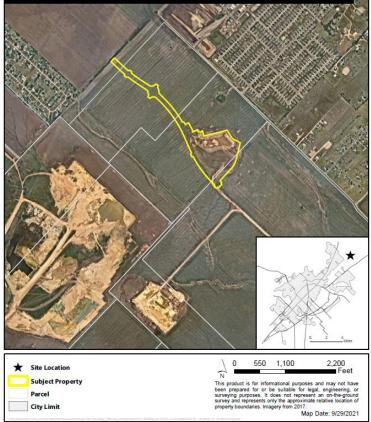
Consider a request by Tracy Bratton, on behalf of Tack Development, Ltd., to approve the Preliminary Plat, consisting of approximately 27.744 acres, more or less, out of the William Hemphill Survey, Abstract No. 221, Hays County, Texas. (A. Villalobos)



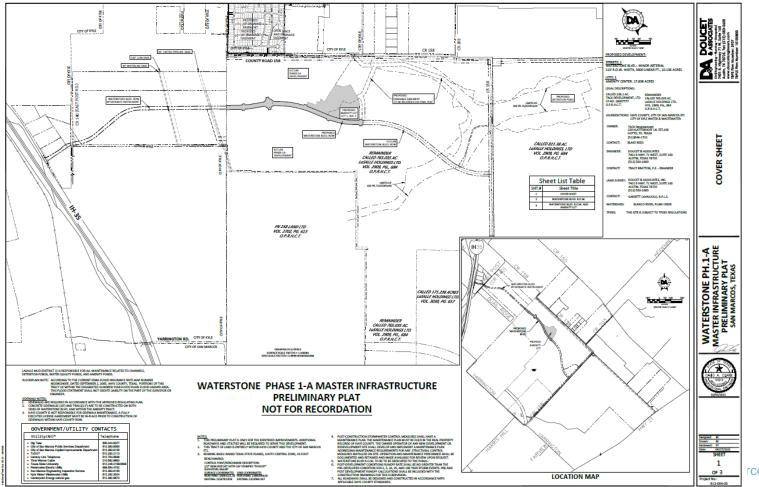
## **Property Information**

- +/- 27.744 acres
- Located within the Waterstone Development Agreement (previously La Salle)
- Located outside the City Limits with a Development Agreement
- Proposing the construction of Waterstone Boulevard and an amenity lot within the development

PC-21-05 Aerial View Waterstone Preliminary Plat Ph 1-A — +/- 1500' South of CR 158 and east of SH 21

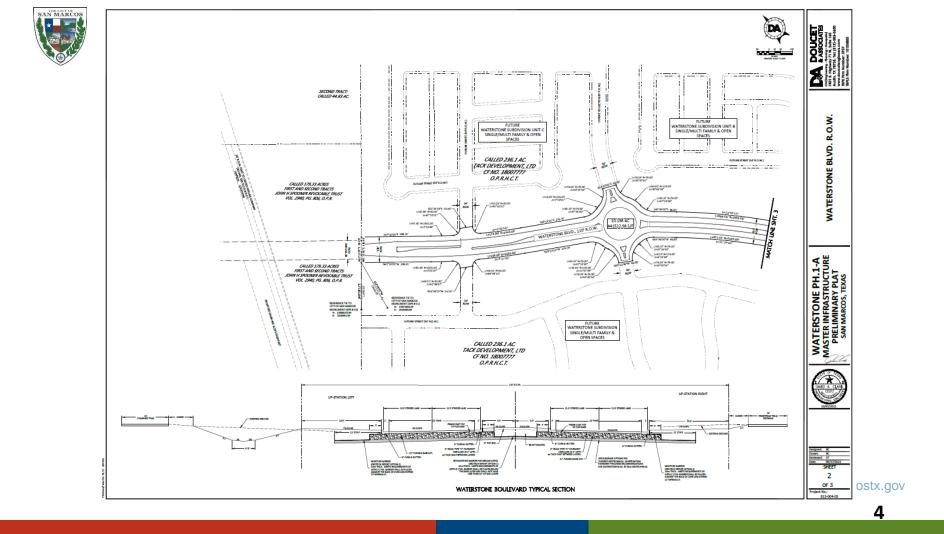


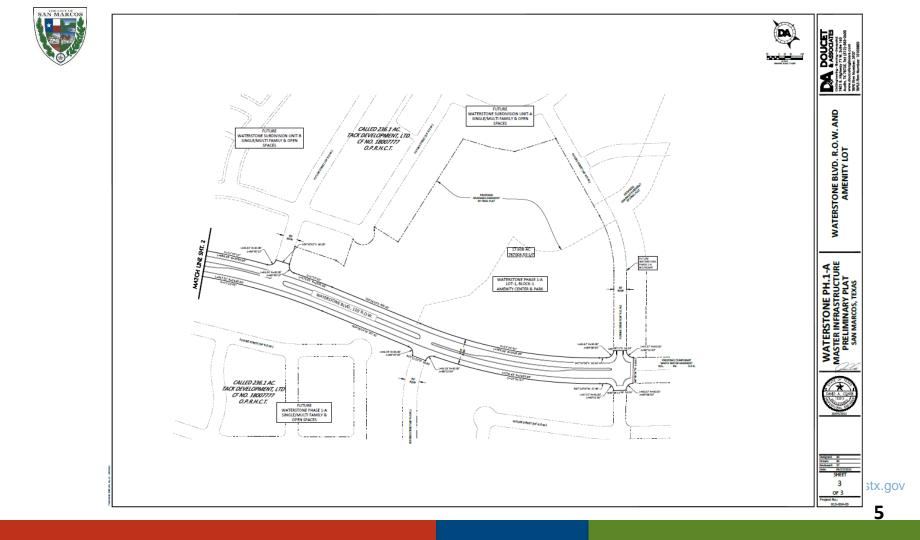




rcostx.gov

3







## **Staff Recommendation**

Staff has reviewed the request in accordance with the Development Code and recommends **approval** of PC-21-05 with the following condition:

1. The Qualified Watershed Protection Plan Phase 2 be approved.

6