

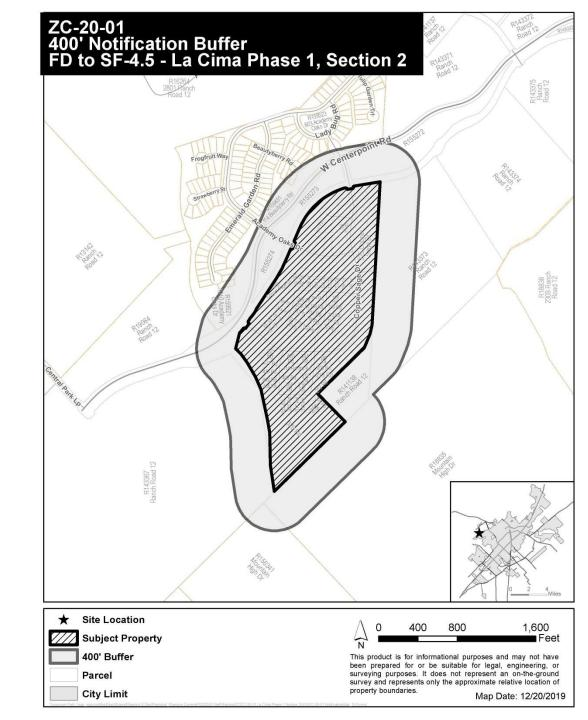
ZC-20-01 (La Cima, Phase 1, Section 2)

Receive a Staff presentation and hold a Public Hearing to receive comments for or against Ordinance 2020-XX, amending the Official Zoning Map of the City by rezoning approximately 56.923 acres, more or less, out of the John Williams Survey, Abstract 490, Hays County, generally located west of the intersection of Old Ranch Road 12 and Wonder World Drive from "FD" Future Development to "SF-4.5" Single Family – 4.5, and including procedural provisions; and consider approval of Ordinance 2020-XX on the first of two readings.

<u>SANJI</u>)APC⊕S

Location:

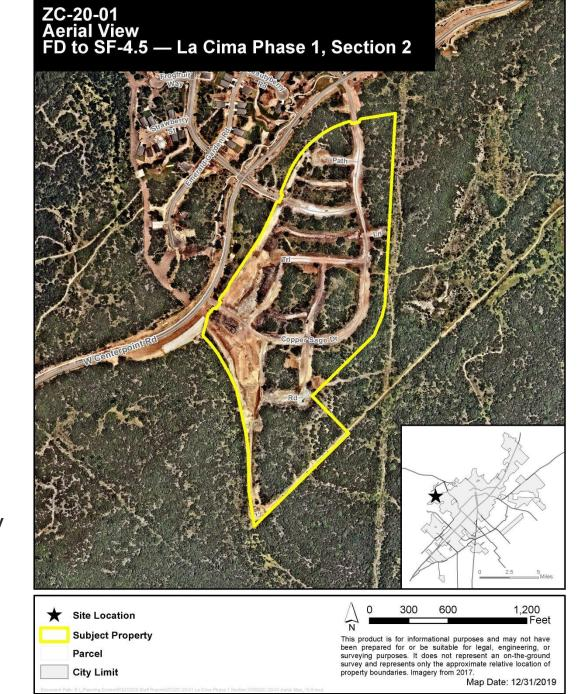
- Approximately 56.923 acres
- Current Configuration: Vacant / Agricultural land
- Surrounding uses include:
 - Single-family (ETJ)
 - San Marcos Academy
 - Vacant / rural
- Located outside the City Limits (Extraterritorial Jurisdiction)



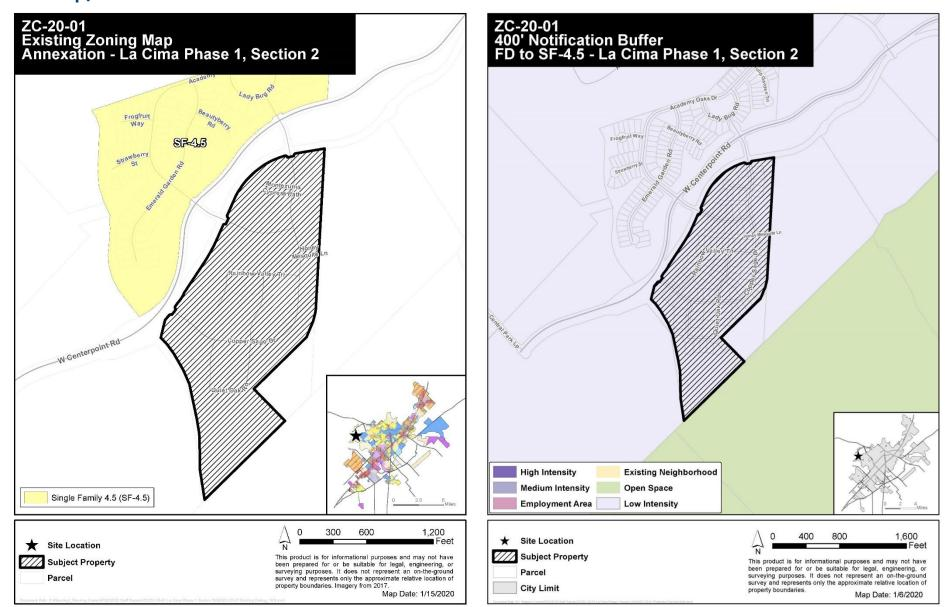
<u>SANJI</u>)APC⊕S

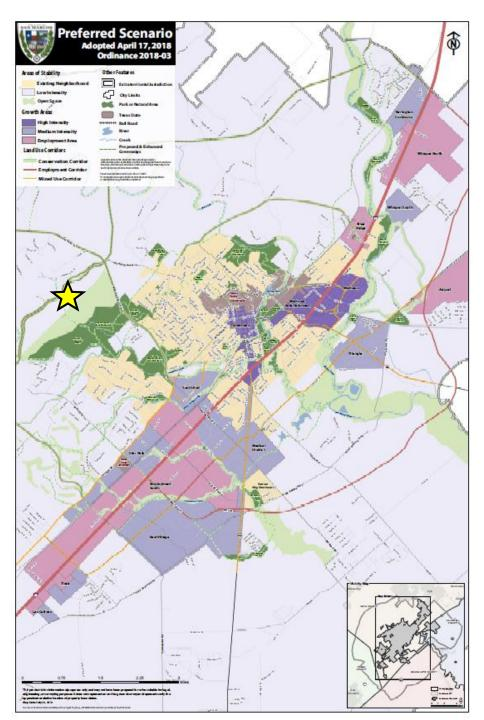
Context & History

- Existing Zoning: Outside City Limits (ETJ)
- Proposed Zoning: Single Family – 4.5 (SF-4.5)
- Proposed SF-4.5 zoning allows for residential uses
- Annexation request is being processed concurrently for property located outside City Limits
 - FD zoning is default classification for newly annexed land.



SANJIMACOS





Comprehensive Plan Analysis

Step 1: Where is the property located on the Comprehensive Plan?

Located in a Low Intensity Zone

"Low Intensity Areas are varied and diverse with respect to environmental sensitivity and development suitability of the land. They are generally made up of larger undeveloped tracts of land where the preservation of sensitive environmental areas, flood hazard areas and agricultural lands should be considered as part of any development proposal. Development in these areas should by guided by the Land Use Suitability Map of the Comprehensive Plan. " (4.1.1.6)



Comprehensive Plan Analysis

Step 2: Is the request consistent with the Comprehensive Plan / District Translation Table?

Applicant is requesting "Conventional Residential" (SF-4.5) within a Low Intensity Zone. Development Agreement in place prior to Code SMTX adoption. Zoning request is consistent with existing Development Agreement.

TABLE 4.1 COMPREHENSIVE PLAN / DISTRICT TRANSLATION

DISTRICT CLASSIFICATION	COMPREHENSIVE PLAN DESIGNATIONS					
	OPEN SPACE/ Agricultural	LOW INTENSITY	EXISTING Neighborhood	MEDIUM OR HIGH Intensity Zone	EMPLOYMENT CENTER	CORRIDOR
Conventional Residential	NP C	NP	5 c			
Neighborhood Density Districts	NP	NP	See Section 4.1.2.4 - 4.1.2.5	NP	NP	С
Character Districts	NP	С		С	NP	С
Special Districts	-	NP	NP	NP	С	С
Legend	= Not Allowed	(PSA Required)	NP=Not Preferred		C = Consider	

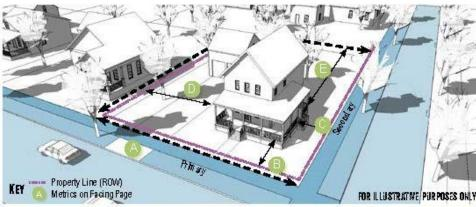


SF-4.5 Zoning Analysis:

- SF-4.5 zoning is primarily intended to accommodate single family detached houses with a minimum lot size of 4,500 square feet. Uses that would substantially interfere with the residential nature of the district are not allowed.
- Allowable Building Types: House, Cottage, Accessory Dwelling Unit, Civic Building
- Proposed rezoning aligns with vision of the Comprehensive Plan, which states that the community needs diversified housing options.
- The property is vacant.

SECTION 4.4.1.4 SINGLE FAMILY - 4.5

SF-4.5









ENERAL DESCRIPTION

The SF-4.5 district is intended to accommodate single family detashed house swith a minimum lot size of 4,500 square feet. Characterized by smaller land scaped areas with moderate set backs and more frequent pedestrian use. Uses that would substantially interfere with the residential nature of the district are not allowed.

DEWSITY		
Units Per Gross Acre	7.5 m ax.	
Imperviou s Cover	60% m ax.	
Occupancy Restrictions	Seption 5.1.4.1	

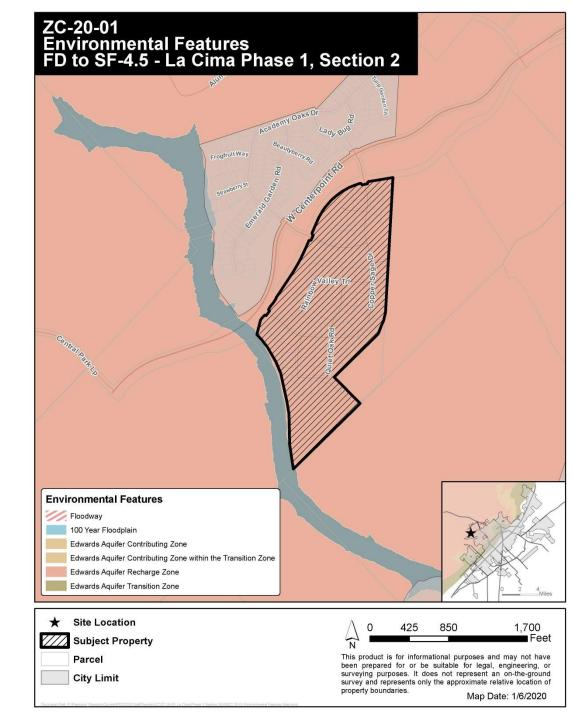
TRANSPORTATION		
Block Perimeter	3,000 ft. max.	Section 3.6.2.1
Stree tac ape Type	Residential	Section 3.8.1.10

BUILDING TYPES ALLOWED	
Accessory Dwelling	Section 4.4.6.1
Hou se	Section 4.4.6.2
Cottage	Section 4.4.6.3
Civic	Seption 4.4.6.15



Environmental Analysis

- Not located in floodplain; floodplain is adjacent
- Existing development standards within Development Agreement to mitigate for impact to natural features



SANJIACOS



SANJINARCOS

Staff Recommendation:

At their January 28, 2020 meeting, the Planning and Zoning Commission recommended <u>approval</u> of the zoning change with a 9-0 vote.

Staff provides this request to the Council for your consideration and recommends <u>approval</u> of the request for a zoning change from "FD" Future Development to "SF-4.5" Single Family – 4.5



Zoning District Comparison Chart

	Existing Zoning:	Proposed Zoning:
Topic	Future Development (FD)	Single Family – 4.5 (SF-4.5)
Zoning Description	The Future Development (FD) District is intended to serve as a temporary zoning district for properties that shall develop in the future, but have been newly annexed and/or are not yet ready to be zoned for a particular Use. Characterized by primarily agricultural use with woodlands and wetlands and scattered buildings.	The CD-3 district is primarily intended to accommodate one and two family houses. Uses that would substantially interfere with the residential nature of the district are not allowed.
Uses	Residential (See Land Use Matrix)	Residential (See Land Use Matrix)
Parking Location	No location standards	No location standards
Parking Standards	2 spaces per dwelling unit (Single Family Detached)	2 spaces per dwelling unit (Single Family Detached)
Max Residential Units per acre	o.4 units per acre (max)	7.5 units per acre (max)
Occupancy Restrictions	N/A	Restricted to a family and up to one other person who is not related to any of the other family members by blood, legal adoption, marriage, or conservatorship
Landscaping	Tree and shrub requirements	Tree and shrub requirements
Building Height (max)	2 stories	2 stories
Setbacks	Based on Zoning District	Based on Zoning District
Impervious Cover (max)	30%	60%
Lot Sizes	Allows a variety of lot sizes depending on Building Type.	Allows a variety of lot sizes depending on Building Type.
Streetscapes	Residential Street: 5' sidewalk for lots smaller than 1 acre, street trees every 40' on center average, 7' planting area between sidewalk and street required.	Residential Street: 5' sidewalk, street trees every 35' on center average, 7' planting area between sidewalk and street required.
Blocks	No Block Perimeter Required	3,000 ft. Block Perimeter max