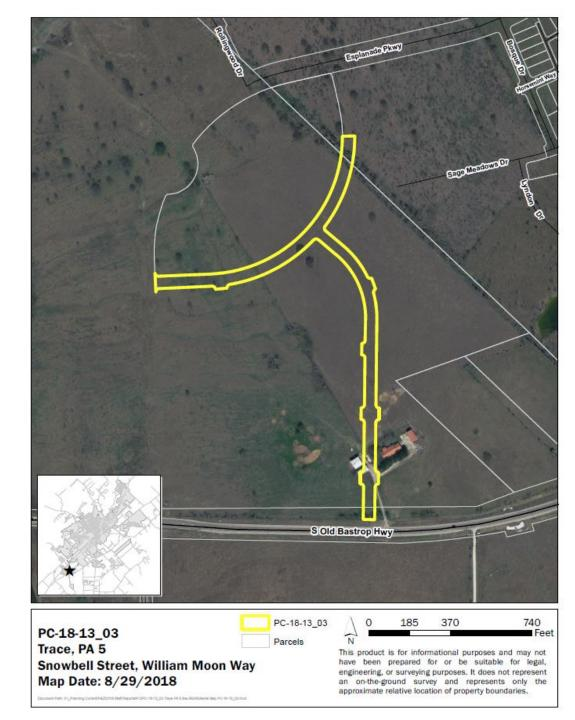
SADJJARCOS

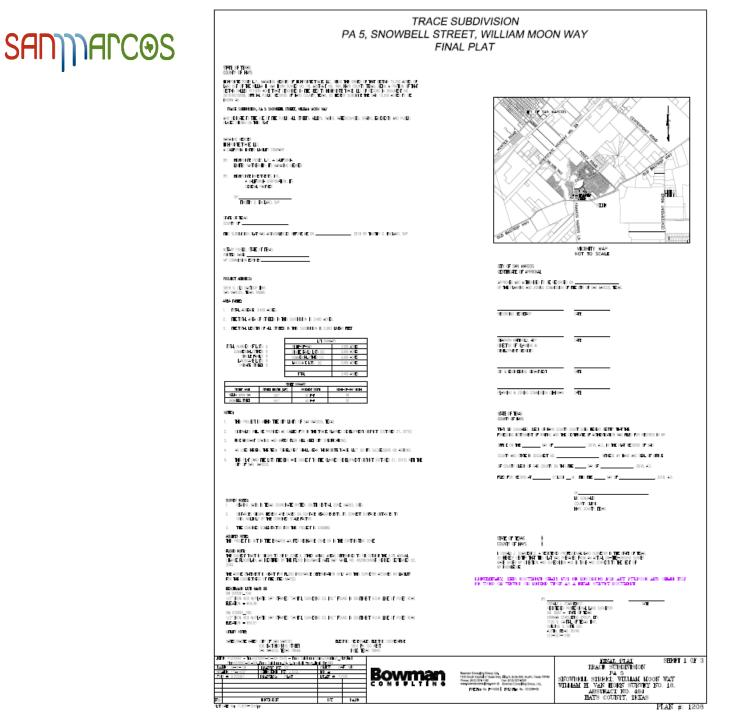
PC-18-13_03 (Trace PA 5, Sec B)

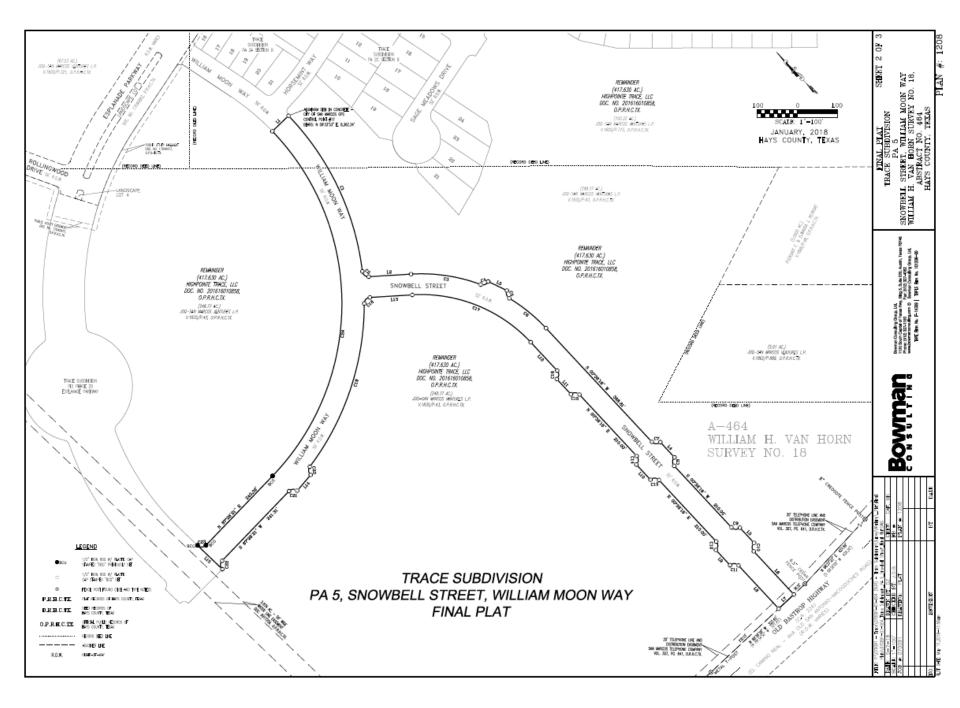
Consider a request by Caren Williams-Murch, on behalf of Highpoint Trace LLC, for approval of a Final Plat for approximately 15.35 acres, more or less, out of the William Van Horn Survey No. 18, Abstract No. 464 located at the intersection of Snowbell Street and William Moon Way. (A. Villalobos)

SAN) Arc⊚s Location:

- +/- 15.35 acres
- Zoned Planned Development District "PDD", with a base zoning of Single-Family "SF-6"
- 2 residential roadways proposed: Snowbell Street, William Moon Way
- Surety for Public Improvements has been fulfilled through the Trace PID









Recommendation:

Staff has reviewed the request and determined the Final Plat meets all requirements of Section 3.2.3.4 and Section 3.4.2 of the Development Code as well as Ordinance 2015-042 and recommends **approval** of PC-18-13_03.